
Environment Monitoring Report



Adani Vizhinjam Port Pvt. Ltd.

Vizhinjam, Kerala

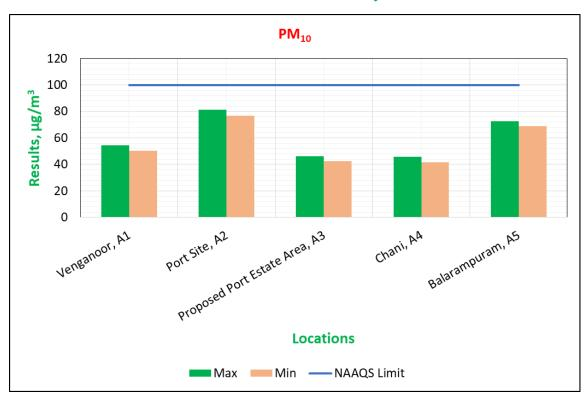
November 2024

Environment Monitoring Locations:

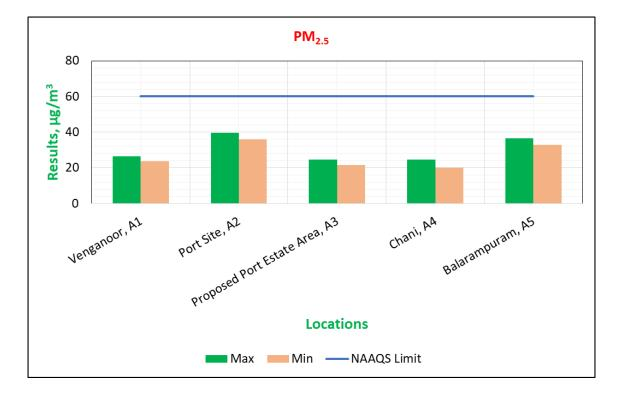
S. No.	Environmental Attribute	Location
1.	Ambient Air Quality Monitoring	Venganoor (A1)
		Port Site (A2)
		Proposed Port Estate Area (A3)
		Chani (A4)
		Balarampuram (A5)
2.	Ambient Noise	Venganoor (Residential) (N1)
		Port Site (Industrial) (N2)
		Proposed Port Estate Area (Residential) (N3)
		Chani (Residential) (N4)
		Balarampuram (Commercial) (N5)
3.	Marine Water/Sediment	Near Kovalam Beach (M1)
		Proposed Dredging Site (M2)
		Port Basin (M3)
		South of Breakwater (M4)
		Inner Approach Channel (M5)
		Kovalam Beach (M6)
4.	Groundwater	Port Site (G1)
		Proposed Port Estate Area (G2)
		PAF Area (G3)
5.	Surface Water	Poovar West Canal (S1)
		Vizhinjam Branch Canal (S2)
		Vellayani Lake (S3)
		Poovar Estuary (S4)

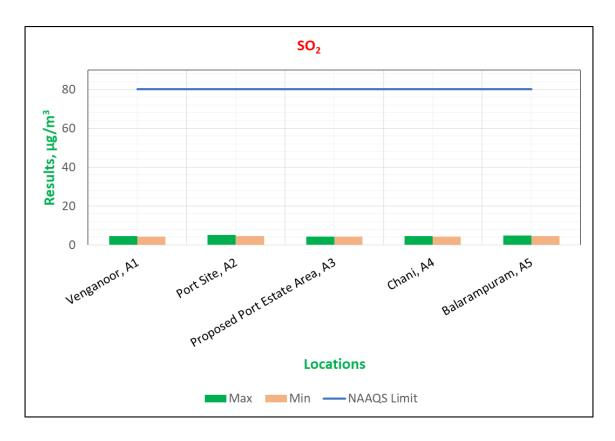
1. Summary of Environmental Monitoring Results for the Month of November 2024:

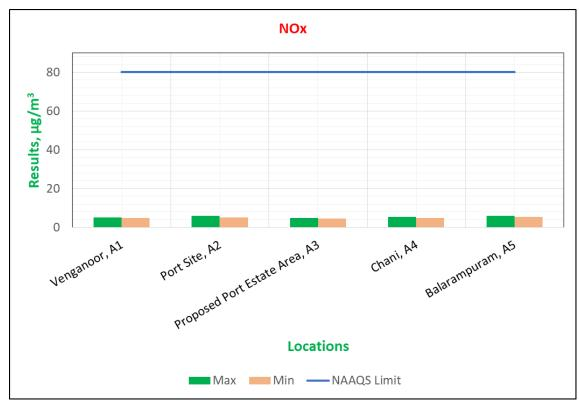
- The ambient air quality monitoring results were observed to be within National Ambient Air Quality Standards (NAAQS), 2009 at all the five locations.
- The Leq values in the locations were within the acceptable limits except Proposed Port Estate site on 08-11-2024 due to noise played from loud speaker on account of festival in Subramanya temple.
- Marine water and sediment samples results were observed to be comparable with the baseline.
- Ground water samples were collected from 3 locations (open wells). All the parameters at all locations were within the acceptable limits as per IS 10500:2012 except turbidity. The water from these locations is not used for drinking purposes.
- Surface water sample results were observed to be comparable with the baseline.

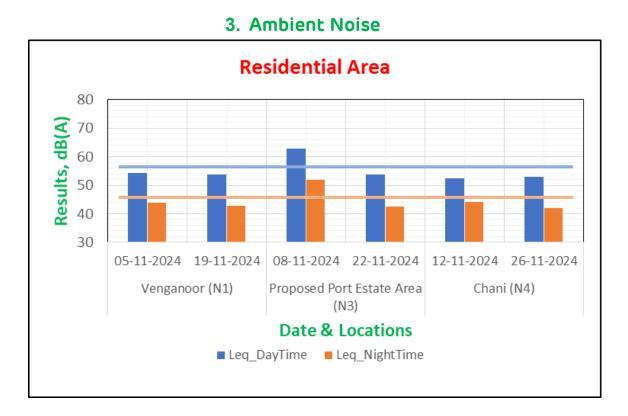


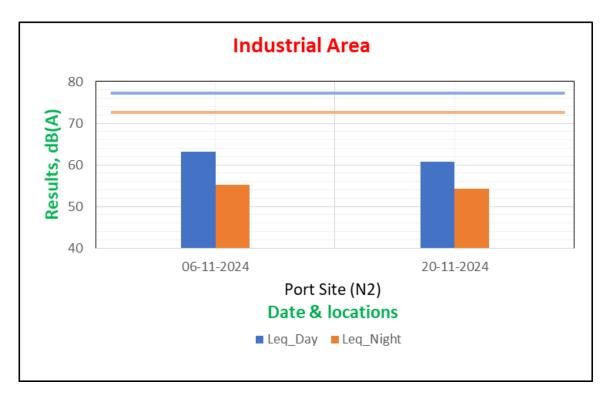
2. Ambient Air Quality



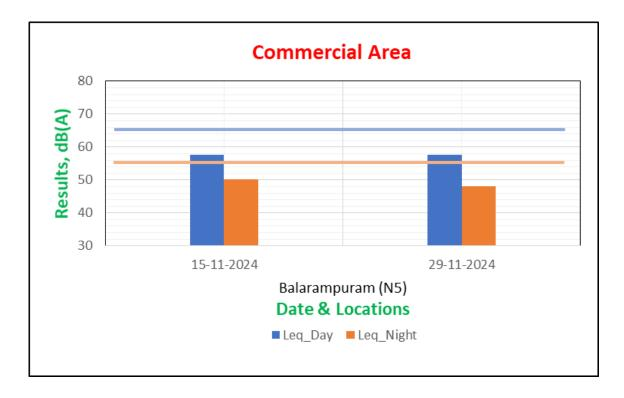




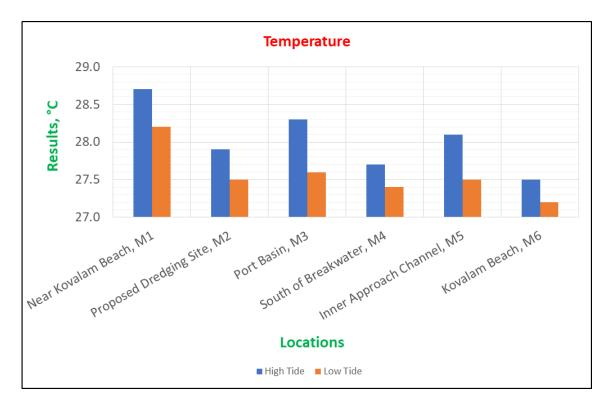


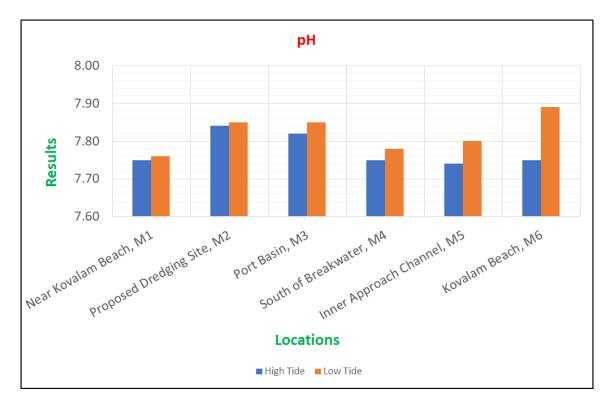


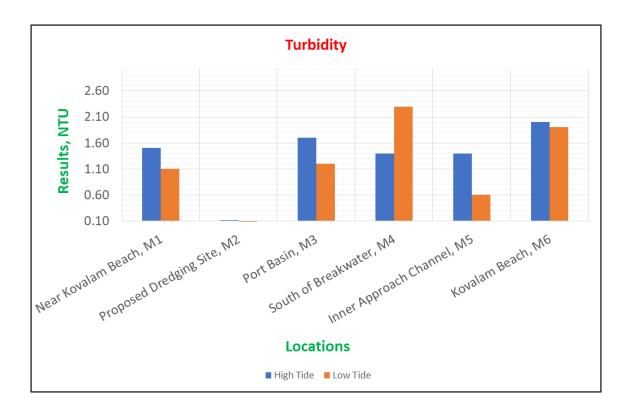
adani Adani Vizhinjam Port Pvt. Ltd. Environmental Monitoring Report November 2024

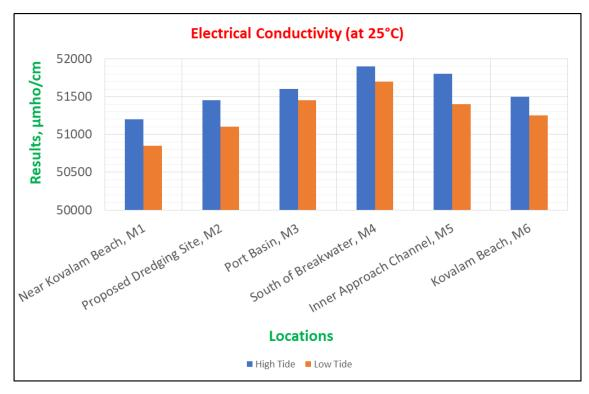


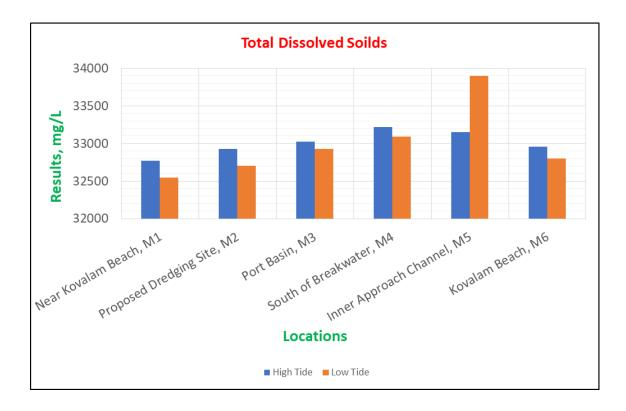
4. Marine Survey4 a. Marine Water Analysis

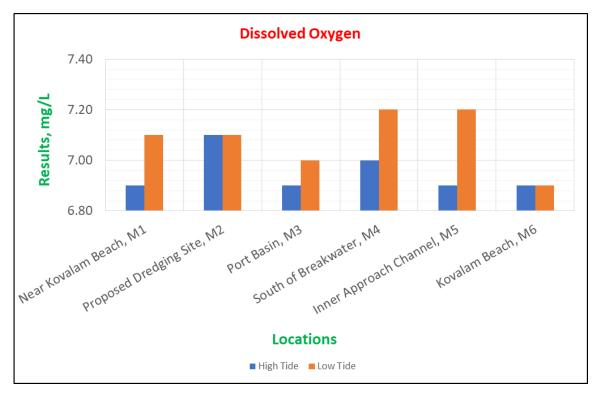


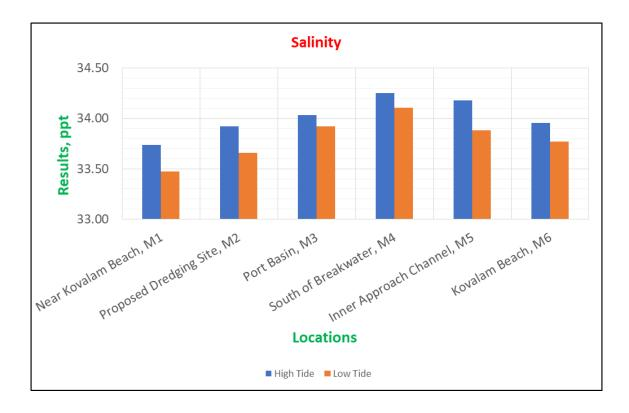


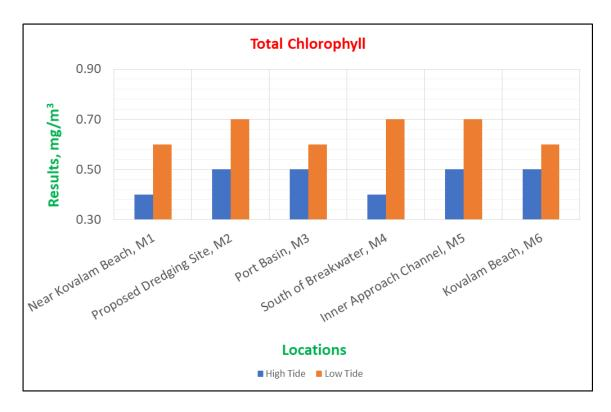


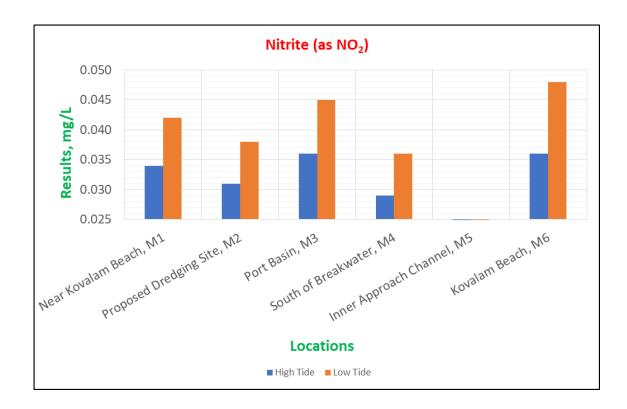




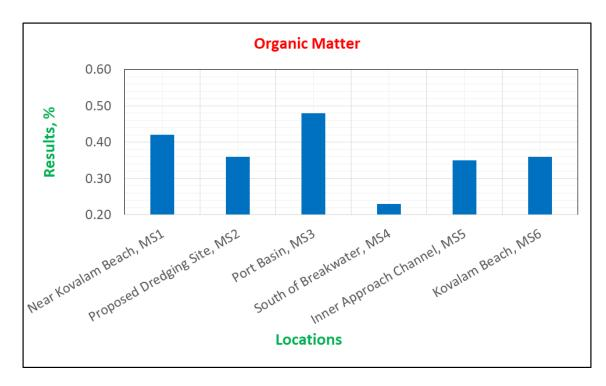


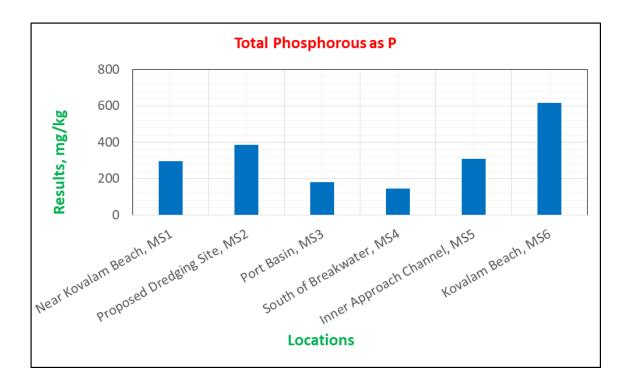


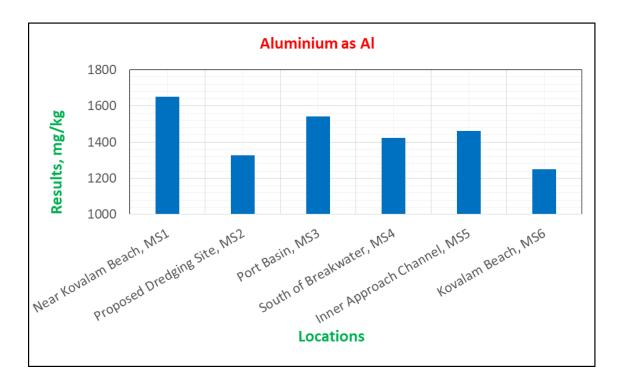


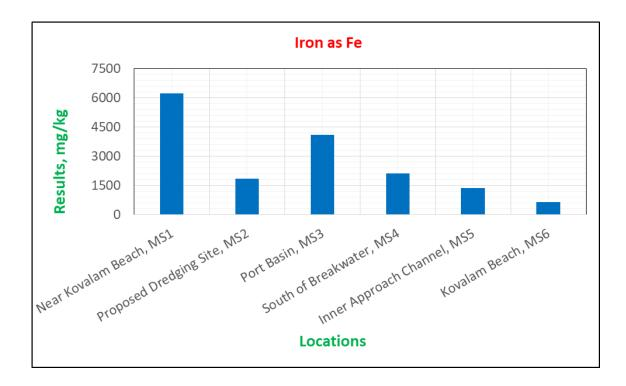


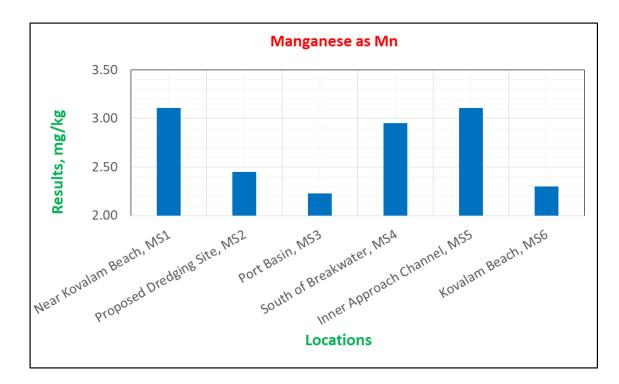
4 b. Sediment Analysis

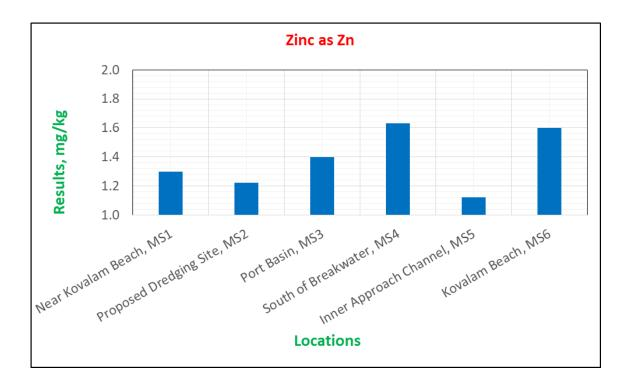


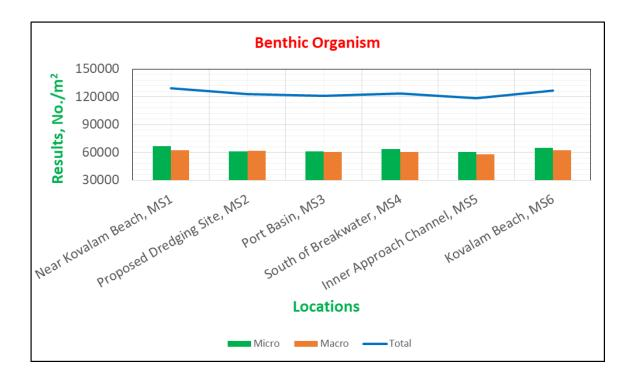


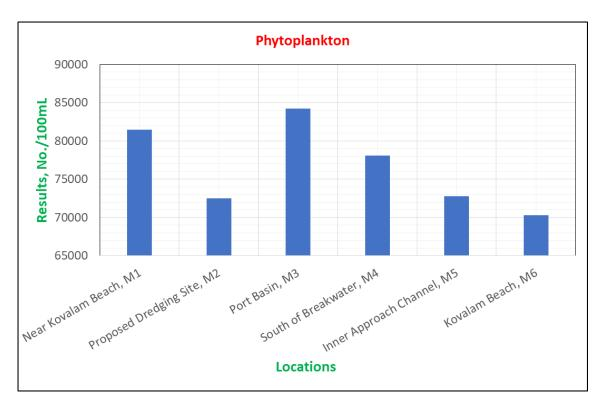






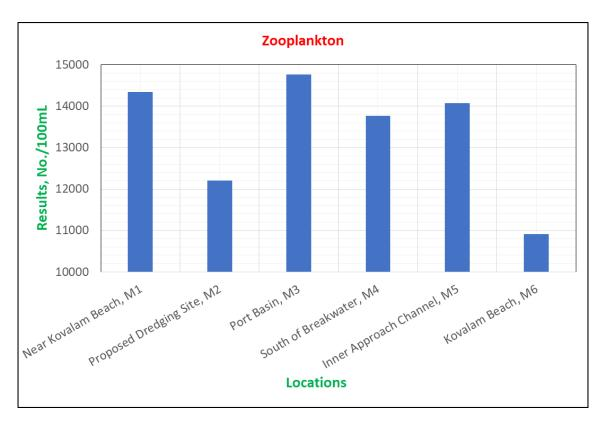




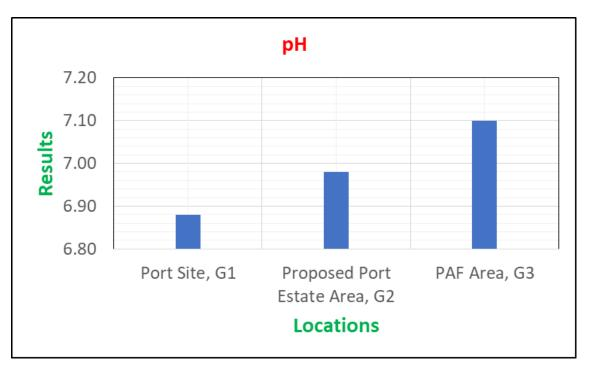


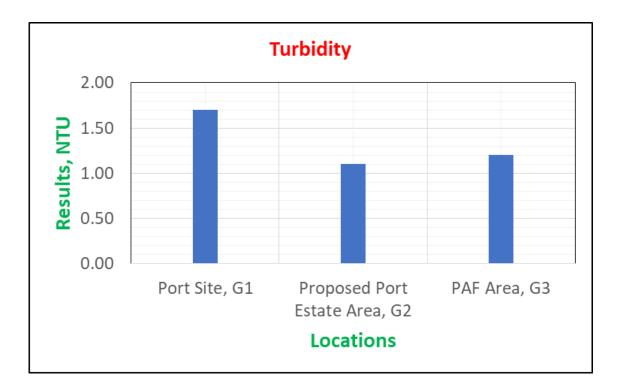
4 c. Phytoplankton Analysis from Marine Samples

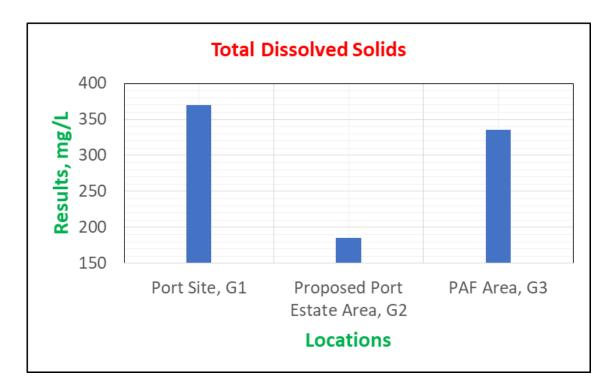
4 d. Zooplankton Analysis from Marine Sample

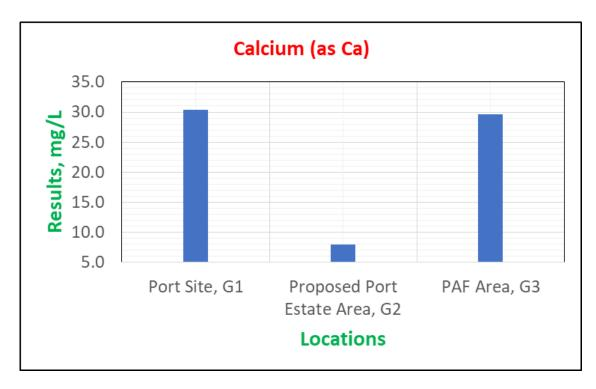


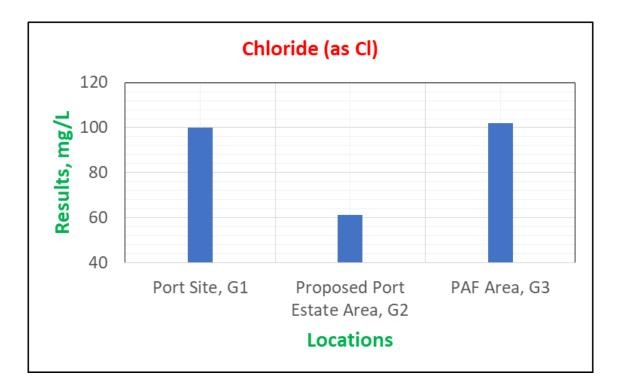
5. Groundwater Analysis



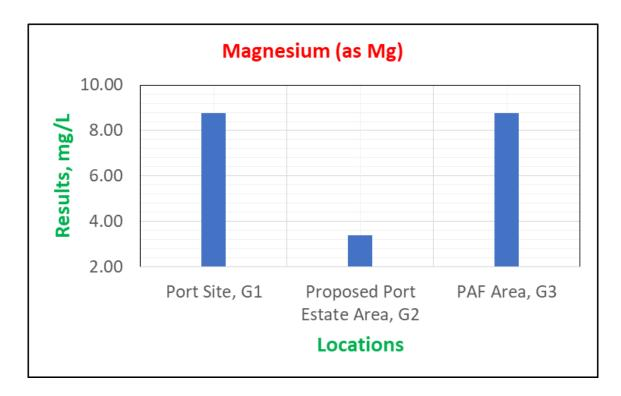


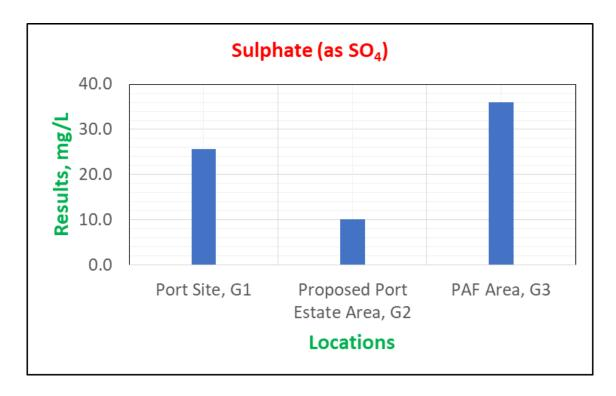


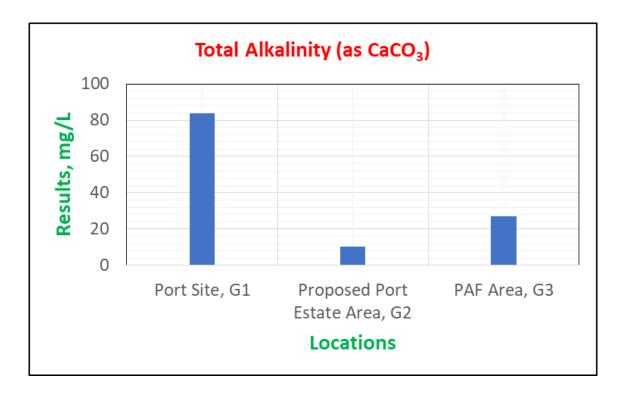


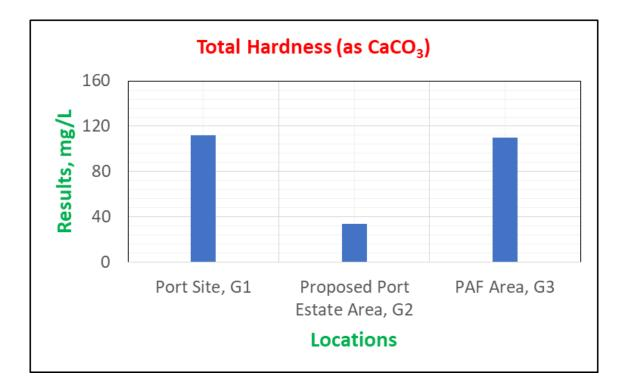












6. Surface Water Analysis

